

IDIQ Contract for Professional Boundary Surveying Services Districts 02, 61, and 62

Contract No. 4400027919

October 12, 2023







17927 Old Jefferson Highway Prairieville, LA 70769

225.744.2100 (P) 1.866.357.1050 (TF) www.tbsmith.com 225.673.6550 (F)

October 12, 2023

Louisiana Department of Transportation and Development (DOTD) 1201 Capitol Access Rd. Baton Rouge, LA 70802

Re: IDIQ Contract for Professional Boundary Surveying Services – Districts 02, 61, and 62 Contract No. 4400027919

To Whom It May Concern:

T. Baker Smith, LLC (TBS) presents a proposal for your review and consideration regarding the abovereferenced request to provide professional surveying services to the Louisiana Department of Transportation and Development (LADOTD). TBS currently has over 270 staff members firm-wide – comprised of land surveyors; civil, structural, mechanical, coastal, and environmental engineers; planners; environmental scientists; biologists; construction administrators; and project representatives. Our professional surveying services include Boundary & Topographic Surveying, Asset Integrity & Waterway Inspection, Hydrographic & Geophysical Surveying, Unmanned Aerial Systems (UAS), Marine Positioning, Laser Scanning, and Dimensional Control Survey.

TBS has previously been selected for statewide surveying retainer contracts to perform topographic surveying, property surveys, right of way mapping, title research reports, title take offs, and title updates for LADOTD projects statewide. As such, TBS is pleased to offer an assembled survey team for this proposal that brings extensive knowledge, understanding, and expertise in the varied tasks in any task order for this IDIQ contract. Licensed to work across the state, our professional surveyors are ready and equipped to work on meaningful projects that improve our way of life. TBS is well positioned to produce high-quality, streamlined deliverables on time, on budget.

We appreciate the opportunity to submit this proposal and look forward to continuing to provide surveying services to LADOTD.

Respectfully,

andree &. Cortes

Andrée F. Cortez, PE, PMP Chief Operations Officer 985.493.2938 | Office Andree.Cortez@tbsmith.com

DOTD FORM: 24-102

PROPOSAL TO PROVIDE CONSULTANT SERVICES

(Revised January 1, 2023)

Prime consultant shall complete the DOTD Form 24-102 without altering the Form's text; however, the instruction and/or guidance for Sections 12 through 23 can be removed but do not remove Section title and number.

ANY CONSULTANT FAILING TO SUBMIT ANY OF THE INFORMATION REQUIRED ON THE DOTD FORM 24-102, OR PROVIDING INACCURATE INFORMATION ON THE DOTD FORM 24-102, MAY BE CONSIDERED NON-RESPONSIVE.

Prime consultant should enter the firm name in the footer at the bottom of this page. (It will carry over to subsequent pages.)

1.	Contract title as shown in the advertisement	IDIQ Contract for Professional Boundary Surveying Services – Districts 02, 61, and 62
2.	Contract number(s) as shown in the advertisement	4400027919
3.	State Project Number(s), if shown in the advertisement	N/A
4.	Prime consultant name (name must match as registered with the Louisiana Secretary of State where such registration is required by law)	T. Baker Smith, LLC
5.	Prime consultant license number (as registered with the Louisiana Professional Engineering and Land Surveying Board (LAPELS) if registration is required under Louisiana law)	Engineering: EF-0003388 Surveying: VF-0000551
6.	Prime consultant mailing address	17927 Old Jefferson Highway Prairieville, LA 70769
7.	Prime consultant physical address (existing or to be established, if location is used as an evaluation criteria)	17927 Old Jefferson Highway Prairieville, LA 70769
8.	Name, title, phone number, and email address of prime consultant's contract point of contact	Jean Reulet, III, PLS Senior Project Manager - Survey 984-493-2953 jean.reulet@tbsmith.com
9.	Name, title, phone number, and email address of the official with signing authority for this proposal	Andrée F. Cortez, PE, PMP Chief Operations Officer 985-493-2938 andree.cortez@tbsmith.com

10.	This is to certify that all information contained herein is accurate and	
	true, and that the team presently has sufficient staff to perform these	
	services within the designated time frame. By submitting this proposal,	
	proposer certifies that it is not engaged in a boycott of Israel and it will,	
	for the duration of its contract obligations, refrain from a boycott of	
	Israel. Proposer also certifies and agrees that the following information	
	is correct: In preparing its response, the proposer has considered all	
	proposals submitted from qualified, potential subcontractors and	
	suppliers, and has not, in the solicitation, selection, or commercial	
	treatment of any subcontractor or supplier, refused to transact or	Si
	terminated business activities, or taken other actions intended to	0.2
	limit commercial relations, with a person or entity that is engaging in	
	commercial transactions in Israel or Israeli-controlled territories, with	00
	the specific intent to accomplish a boycott or divestment of Israel.	
	The proposer also has not retaliated against any person or other	
	entity for reporting such refusal, termination, or commercially limiting	
	actions. DOTD reserves the right to reject the response of the bidder	
	or proposer if this certification is subsequently determined to be false,	
	and to terminate any contract awarded based on such a false response.	
	and to terminate any contract awarded based on such a faise response.	

11. If a Disadvantaged Business Enterprise (DBE) goal has been set for this advertisement, indicate which firm(s) will be used to meet the DBE goal and each firm(s)' percentage.

all	andree S. Cortz	
	Signature above shall be the same person listed in	Section 9:
g in vith	October 12, 2023	
	Date:	
iting der alse, onse.		
⁻ this E	<u>Firm:</u> n/a	

12. Past Performance Evaluation Discipline Table:

As indicated in the advertisement, insert the completed table here. The percentages for the prime and sub-consultants must total 100% for each past performance evaluation discipline, as well as the overall total percent of the contract.

The only past performance evaluation disciplines to be used are: Road, Bridge, Traffic, CE&I/OV, Geotech, Survey, Environmental, Data Collection, Planning, Right-of-Way, CPM, ITS, Appraiser and Other (please specify).

Sub-consultants are not allowed to be used for this proposal. Fill in the table by identifying only those evaluation disciplines consistent with the approach and methodology proposed in Section 18 of the DOTD Form 24-102*, and the percentage of work in each past performance evaluation discipline to be performed. The percentage estimated for each evaluation discipline is for evaluation purposes only and will not control the actual performance or payment of the work.

Past Performance	% of Overall Contract
Evaluation Discipline(s)	T. Baker Smith (Prime)
Survey	100%

13. Firm Size:

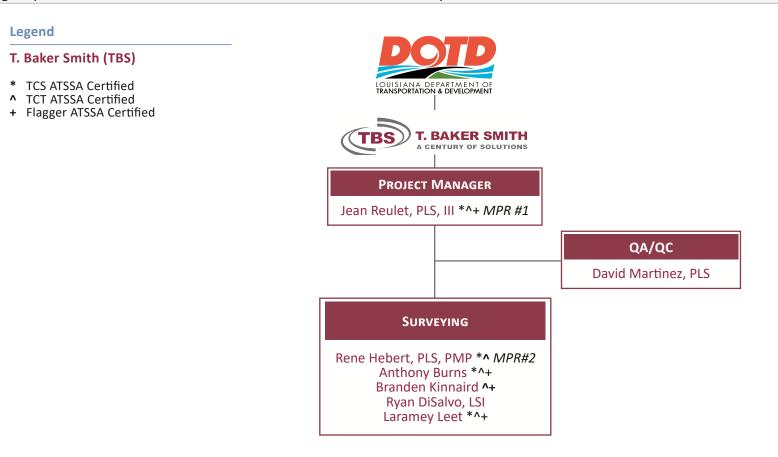
For all firms that are part of this team, indicate the approximate number of personnel to be committed to this contract, by DOTD Job Classification and the total number of personnel within the firm that could provide support, if needed. If a specialized job classification is required and not included on the DOTD job classification list, specify "Other (please specify)" and include the classification title inside the parentheses. The DOTD Job Classification(s) to be used can be found at the following link:

http://wwwsp.dotd.la.gov/Inside_LaDOTD/Divisions/Engineering/CCS/Job_Qualification/Job%20Classifications%20with%20Descriptions.pdf

Firm name	DOTD Job Classification	Number of personnel committed to this contract	Total number of personnel available in this DOTD Job Classification (if needed)
	Surveyor	3	7
TRS T. BAKER SMITH	Party Chief	2	31
A CENTURY OF SOLUTIONS	Senior Technician	2	16

14. Organizational Chart:

Provide an organizational chart showing ALL relevant prime consultant and sub-consultant (if applicable) personnel assigned to the contract, area of project responsibility for each, and reporting lines for the purposes of this contract. An individual's role does not necessarily have to match their DOTD job classification identified in Section 13. If applicable, identify all personnel performing traffic engineering analysis and/or QC of traffic engineering analysis by placing an asterisk next to their name. Include the certificates required by the Traffic Engineering Process and Report Training Requirements article of the Advertisement in Section 20. It is acceptable to use an 11x17 format for Section 14.



Additional Personnel

The TBS team is supported by over 270 associates including 140+ survey personnel, 15 registered professional surveyors, 29 licensed professional engineers, 26 CAD operators, as well as a full workforce of licensed engineering interns; survey technicians; engineering technicians; field survey crews; rodman and instrument man; construction inspectors; GIS; and other auxiliary personnel.

15. Minimum Personnel Requirements:

Use the table below to identify both prime consultant and sub-consultant staff designated to work on this contract meeting the Minimum Personnel Requirements (MPRs) specified in the advertisement. Ensure the résumé reflects the required experience stated in the MPR. Make sure the P.E. discipline is also listed (highlighted in table) that is meeting the MPR; e.g. professional civil engineer should show the discipline of the license as civil if meeting that MPR.

MPR No.	Personnel being used to meet the MPR (Individual(s) may not satisfy more than one MPR unless specifically allowed by Attachment B of the advertisement)	Firm employed by	Type of license and discipline meeting MPR/certification & number (Ex: PE # - Civil)	State of license	License / certification expiration date
1	Jean Reulet, III, PLS		Professional Land Surveyor / Survey / PLS #5145	LA	3/31/2024
2	Rene Hebert, PLS, PMP	T. BAKER SMITH	Professional Land Surveyor / Survey / PLS #5070	LA	3/31/2024

Résumés shall be provided for all prime and sub-consultant personnel listed in Sections 14 and/or 15 of the proposal. Résumés of personnel not identified in Section 14 or Section 15 of the proposal should not be included and will not be evaluated. Résumés should be limited to 2 pages per person. Any certificates required by the advertisement are to be placed in Section 20.

Firm em	Firm employed by: T. Baker Smith, LLC							
Name	Jean Reulet, III, PLS			Years of relevant experience with this employer	2			
Title	Senior Project Manage	er		Years of relevant experience with other employer(s)	13			
Degree(s) / Years / Spe	Degree(s) / Years / Specialization			cience / 2011 / Geomatics				
Active registration num	ber / state / expiration	n date	PLS.0005145	/ Louisiana / 03.31.2024				
Year registered	2015	Discipline	Professional L	and Surveyor				
Contract role(s) / brief	description of respons	ibilities	Jean will serve	e as the overall Survey Project Manager and satisfies MPR #1.				
Experience dates (mm/yy–mm/yy)	Experience and qual intersection", etc. E	lifications relev xperience date	ant to the pro	posed contract; i.e., "designed drainage", "designed gird r the years of experience specified in the applicable MPR	ers", "designed S(s).			
Jean Reulet, III, PLS has served in various roles as a professional land surveyor since 2015. His field experience for LADOTD projects began in 2011 where he been involved in dozens of Rights of Way Mapping Projects of various sizes across the state of Louisiana. He has participated in all stages from field data collect to final Right of Way Map preparation according to LADOTD's Location and Survey Manual. This experience has enabled Jean to develop a very thorough Q process which has been used to train a highly skilled project team.				eld data collection				
9/21-01/23	9/21-01/23 Contract 44-17598 – Rural Bridge Replacement Initiative Phase I (47 bridge structures); LADOTD; Districts 04, 05, 08, 58–Surver Project Manager. Coordinated field crews, processed data daily, and provided QA/QC of deliverables. TBS performed controct topographic, and right of way surveys for the replacement of 47 bridge structures in the northern Louisiana. Data was captured to detail the existing bridges themselves, roadways on either side, and surrounding terrain to ensure proper tie into to existing surface Cross sections of the channels they cross were also surveyed to provide information for hydraulic modeling. Data is then processed and QA/QC performed and coordinated with in-house engineers designing the replacement bridges. Property surveys of affected tracts of land were also surveyed for any takings or servitudes, and these lines portrayed on right of way maps.							
07/21-07/23 Contract 4400019336 – Rural Bridge Replacement Initiative Phase 2 (40 bridge structures); LADOTD; Districts 04 & 05–Pr Surveyor. Coordinate field crews, process data daily, and provide QA/QC of deliverables. TBS performs control, topographic, and of way surveys for the replacement of 40 bridge structures. Data is captured to detail existing bridges, roadways, and surrour terrain to ensure proper tie into existing surfaces. Cross sections of channels crossed is surveyed to provide information for hydr modeling. Data is processed, QA/QC performed, and coordinated with in-house engineers designing the replacement bridges. Prop surveys of affected tracts of land surveyed for any takings or servitudes, and these lines portrayed on right of way maps.					ographic, and right s, and surrounding ation for hydraulic t bridges. Property			
07/22-12/22			• •	to LA 621); Ascension Parish Government; Ascension of the Move Ascension of the Move Ascension of the Move Ascen	-			
07/21-01/22	(1//)(-(1//))			erie, LADOTD, St. James & Lafourche Parishes, LA – Project Su netrical widening of a 2.7 mile stretch of LA 20 near Vacherie,	,			
12/21	Responsible for topog	graphic surveys,	crew coordina	scension Parish Government; Ascension Parish, LA–Survey tion, oversight of data processing, deliverable preparation, tht of way maps including 12 parcels for the 6.8 mile roadway	title take off, title			

11/20 - 07/21 *	H.012569: LA 113: Little Sugar Creek Bridge; LADOTD; Beauregard Parish, LA-Survey Dept. Assistant Manager. Performed field creve coordination, data processing, Title Research and Project QAQC for Property Survey and Right of Way Maps.
06/20-07/21 *	H.000358.5: US 190: LA 415 & RR Overpass Repl (HBI); LADOTD; West Baton Rouge Parish, LA–Sr. Project Manager. Performed dat processing, title research and project QAQC for Property Surveys and Right of way Maps.
05/20 – 03/21 *	H.012039: LA 372: Creek Bridge-Right-of-Way and Property Maps; LADOTD; Allen Parish, LA–Sr. Project Manager. Performed data processing title research and project QAQC for Property Surveys and Right of way Maps.
08/20-02/21 *	H.011993 LA 10: Bayou Carron Bridge; LADOTD, St. Landry Parish, LA–Sr. Project Manager. Performed data processing, title research an project QAQC for Property Surveys and Right of way Maps.
11/19 – 12/20 *	H.001344.5: US 190: LA 437-US 190 BUS (PH 1); LADOTD; St. Tammany Parish, LA–Sr. Project Manager. Performed data processing, titl research and project QAQC for Property Surveys and Right of way Maps.
08/20 - 11/20 *	H.004100.5 I-10: LA 415 to Essen on I-10 and I-12; LADOTD; East and West Baton Rouge Parishes, LA–Sr. Project Manager. Performed dat processing, title research and project QAQC for Property Surveys and Right of way Maps.
08/18 - 09/20 *	H.005967.5: Nelson Road Extension; LADOTD; Calcasieu Parish, LA-Sr. Project Manager. Performed data processing, title research an project QAQC for Property Surveys and Right of way Maps.
04/19-12/19*	H.007811.5: Comite River Diversion; LADOTD; East Baton Rouge Parish, LA-Sr. Project Manager - Performed data processing, title research project QAQC and management for Property Surveys and Right of way Maps.
04/17 – 10/19 *	H.002151.5: LA 339 & LA 339S Bayou Parc; LADOTD; Lafayette Parish, LA-Sr. Project Manager - Performed field data collection, dat processing, title research and project QAQC for Property Surveys and Right of way Maps.
10/17 – 01/19 *	H.009481.5: LA 20 Bayou Chevreuil Bridge; LADOTD; St. James and Lafourche Parishes, LA-Sr. Project Manager. Performed data processing title research and project QAQC for Property Surveys and Right of way Maps.
02/16 - 10/18 *	H.010331: US 90: Floodwall – Chef Pass Bridge; LADOTD; Orleans Parish, LA-Sr. Project Manager – Performed field data collection, dat processing, title research and project QAQC for Property Surveys and Right of way Maps.
06/18 - 08/18 *	H.009620: I-10 West of LA to I-210 Interchange; LADOTD; Calcasieu Parish, LA–Sr. Project Manager. Performed data processing, title researce and project QAQC for Property Surveys and Right of way Maps.
02/16 - 04/18 *	H.008322: LA 360: Rouge Bayou Bridge Replacement; LADOTD; St. John The Baptist Parish, LA-Sr. Project Manager. Performed dat processing, title research and project QAQC for Property Surveys and Right of way Maps.
04/17 – 09/17 *	H.010890: Roundabout at Hollywood Road-Right-of-Way and Property Maps; LADOTD; Terrebonne Parish, LA–Sr. Project Manage Performed data processing, title research and project QAQC for Property Surveys and Right of way Maps.
03/12 - 04/12 *	H.002373.5: LA 16 at LA 22 Roundabout; LADOTD; Livingston Parish, LA–Survey Crew Chief. Performed field data collection, data processing and Title Take-Offs for Property Survey and Right of Way Maps.
10/11 - 12/11 *	H.002262.5: Drain Canal Bridge on LA 45; LADOTD; Jefferson Parish, LA–Survey Crew Chief. Performed field data collection, data processing and Title Take-Offs for Property Survey and Right of Way Maps.
* Previous Employe	er la

Firm emp	loyed by: T. Baker Smi t	th, LLC			
Name	David L. Martinez, PLS			Years of relevant experience with this employer	40
Title	Discipline Leader, Surve	ey		Years of relevant experience with other employer(s)	0
Degree(s) / Years / Spec	ialization		Bachelor of S	cience / 1982 / Mechanical Engineering Technology	
Active registration num	ber / state / expiration	date	PLS.0004614	/ Louisiana / 09.30.2025	
Year registered	1989	Discipline	Land Surveyo	r	
Contract role(s) / brief c	lescription of responsil	oilities	David will ove	ersee all QA/QC activities related to this contract.	
Experience dates (mm/yy–mm/yy)	Experience and quali intersection", etc. Ex	fications relev perience date	ant to the pro s should cove	posed contract; i.e., "designed drainage", "designed girc r the years of experience specified in the applicable MPI	lers", "designed R(s).
activities of survey parties is also in direct control of t	engaged in all aspects o he transfer of field inform rvey Group. The Survey (f surveying serv nation by the su Group works in	vices provided b urvey techniciar conjunction wi	copographic, boundary, and hydrographic surveys and is responsibility for the product generated by TBS. He has direct responsibility for the product generated ins in preparation of the final documents. David plans, schedule th all other divisions at TBS, cataloging existing topography v ental documentation.	in the field, and he es, and coordinates
06/22		•		nment; Lafayette Parish, LA–Senior Supervising Surveyor. Ove plats for off-system bridge program for Lajaunie Road/Latera	
02/18–08/21		-	(LA 435 to LA 40/41); LADOTD; St. Tammany Parish, LA–Senior Supervising Surveyor. Supervised ile 4-lane SA-3 roadway from LA 435 to Bush, LA.		
10/18	ENG-17-013, LA 3127 Responsible for Project	Extension (LA QA/QC for the	70 to LA 1); A 6.8 mile roadv	scension Parish Government; Ascension Parish, LA–Survey vay extension project.	Discipline Leader.
09/17	-	-		herie; LADOTD; St. James & Lafourche Parishes, LA–Project the final roadway maps for the asymmetrical widening of a 2.7	
07/14–07/15	topographic survey and	d crew coordina	ation for the to	70; LADOTD; Assumption Parish, LA –Senior Supervising Surpographic surveys and control sketches, supervised property letour roadway through virgin territory.	, .
02/11-07/12		-	•	ourche; LADOTD; Lafourche Parish, LA–Senior Supervising S ay mapping for off-system bridge replacement and roadway a	
04/05–03/07	-			d; LADOTD; Terrebonne Parish, LA –Senior Supervising Surve bhic survey; boundary survey for 2-mile, 4-lane UA-2 roadway	, 0

16. Staff Exp	erience:					
	Firm emp	oloyed by: T. Baker Smit	h, LLC			
	Name	Rene Hebert, PLS, PMP			Years of relevant experience with this employer	16
	Title	Survey Lead Profession	al		Years of relevant experience with other employer(s)	2
Degree(s) / '	Years / Spec	ialization		Bachelor of S	cience / 2008 / Geomatics	
Active registration number / state / expiration date		PLS.0005070	/ Louisiana / 03.31.2024			
Year register	red	2011	Discipline	Survey		
Contract rol	e(s) / brief d	description of responsit	oilities	Rene will serv	e as Professional Land Surveyor for this contract and satisfies MI	PR #2.
Experience of (mm/yy–mn		Experience and qualif intersection", etc. Exp	ications relev perience date	vant to the pro	pposed contract; i.e., "designed drainage", "designed gird r the years of experience specified in the applicable MPI	lers", "designed R(s).
the technical services. He c Rene has gair	l aspect of s coordinates v ned valuable c surveys inc	urveying projects includii vork among project techn experience surveying the luding multi-beam, single	ng producing icians, field cre e environment	and revising dr ew coordinator, cof south Louisi	D survey projects where he has been responsible for oversed awings, sketches, plans, etc. for contract documents and Q field survey personnel, and other required professionals work ana including topographic, boundary and GPR surveys and un ustical soundings, magnetometry and other bathymetric sur	C/QA of surveying king on the project. nderwater acoustic
05/21-	-07/23	Professional. TBS perfo detail existing bridges, r	rms control, to oadways, and	opographic, and terrain to ensur	nitiative Phase 2 (40 bridge structures); LADOTD; Districts 04 d ROW surveys for the replacement of 40 bridge structures. I re proper tie into existing surfaces. Cross sections of channels s processed, QA/QC performed, and coordinated with in-house	Data is captured to crossed is surveyed
08/17-	01/22	Responsible for the sup data processing, deliver	ervision of the able preparati	topographic su ion and also sur	cherie; LADOTD; St. James & Lafourche Parishes, LA–Survey rvey of a 2.7 mile stretch of LA 20 near Vacherie, LA. Oversaw veyor of record for the Final R/W Maps. Oversaw the survey t orrow canal, and substandard bridge design width and sight I	crew coordination, hrough challenging
02/15-	05/22		•		ernment; Lafayette Parish, LA–Survey Lead Professional. Proj d right of way plats for off-system bridge program for Lajau	
05/14-	-06/19				40/41); LADOTD; St. Tammany Parish, LA –Survey Lead Pronap production including 101 parcels for new 5.5-mile, four-la	
02/18-	-12/18	Responsible for oversee off, property surveys, p	eing topograpl repared base a	hic surveys, cre and final right o	scension Parish Government; Ascension Parish, LA–Survey w coordination, oversight of data processing, deliverable pre f way maps for 30% design and right of way mapping. The pro d highway to the south of the City of Donaldsonville, LA.	paration, title take
10/17-	-12/18	Responsible for oversee	eing topograpi	hic surveys, cre	; Ascension Parish Government; Ascension Parish, LA–Survey w coordination, oversight of data processing, deliverable pre way maps for multiple projects as part of the Move Ascensio	paration, title take

F	irm emp	loyed by: T. Baker Smith ,	, LLC				
	lame	Anthony Burns			Years of relevant experience with this employer	1	
Т	ītle	Project Manager			Years of relevant experience with other employer(s)	19	
Degree(s) / Years / Specialization				N/A			
Active registrat	ion numl	ber / state / expiration da	ate	N/A			
Year registered		N/A	Discipline	N/A			
Contract role(s)) / brief d	lescription of responsibil	ities	Anthony will s	serve as survey field crew manager on this contract.		
Experience date (mm/yy–mm/y		Experience and qualification intersection", etc. Expe	ations releva rience dates	ant to the prop s should cover	posed contract; i.e., "designed drainage", "designed girder the years of experience specified in the applicable MPR(s	rs", "designed 5).	
topographic, rig familiar with LA [ht of way DOTD Loca	r, and boundary surveys. ⊢ ation and Survey Procedure	lis experiences, manuals, a	e includes con and software pr	I project manager with numerous LA DOTD and City-Parish ventional and terrestrial LiDAR, and mobile LiDAR scanning. ograms with respect to all requirements. He manages our surv nd Flagger certifications, and is TWIC and OSHA certified.	He is thoroughly	
09/22 – 05	/23	H.014264 LA 556: Bridges title research and project			; Jackson and Lincoln Parishes, LA-Project Manager. Performer and Right of way Maps.	d data processing,	
08/20 – 11/	′20 *	H.004100.5 I-10: LA 415 data processing, title rese		-	ADOTD; East and West Baton Rouge Parishes, LA–Project Ma Property Surveys.	anager. Performed	
08/18 – 09/	′20 *	H.005967.5: Nelson Road project QAQC for Propert	-	-	sieu Parish, LA-Project Manager. Performed data processing, Maps.	title research and	
04/14 - 10/	′19 *	H.002151.5: LA 339 & LA and project QAQC for Pro	-		Lafayette Parish, LA-Project Manager. Performed data process way Maps.	sing, title research	
02/16 – 10/	′18 *				OTD; Orleans Parish, LA-Project Manager. Performed field da erty Surveys and Right of way Maps.	ta collection, data	
06/18 – 08/	′18 *	H.009620: I-10 West of L research and project QAC			DOTD; Calcasieu Parish, LA –Project Manager. Performed dat Right of way Maps.	a processing, title	
03/12-04/	03/12 – 04/12 * H.002373.5: LA 16 at LA 22 Roundabout; LADOTD; Livingston Parish, LA–Survey Crew Chief. Performed field data collection, data processing, and Title Take-Offs for Property Survey and Right of Way Maps.						
10/11 - 12/	10/11 – 12/11 * H.002262.5: Drain Canal Bridge on LA 45; LADOTD; Jefferson Parish, LA–Survey Crew Chief. Performed field data collection, data processing, and Title Take-Offs for Property Survey and Right of Way Maps.						
*Previous Emplo	oyer						

	Firm emp	bloyed by: T. Baker Smi	th, LLC			
(and)	Name	Branden Kinnaird			Years of relevant experience with this employer	1
N	Title	Party Chief			Years of relevant experience with other employer(s)	4
Degree(s) / Ye	ears / Spec	ialization		N/A		· ·
Active registr	ation num	ber / state / expiration	date	N/A		
Year registered N/A Discipline		N/A				
Contract role	(s) / brief (description of responsi	bilities	Branden will s	serve as survey party chief on this contract.	
Experience da (mm/yy–mm)		Experience and quali intersection", etc. Ex	fications relev perience date	ant to the pro s should cove	posed contract; i.e., "designed drainage", "designed gird r the years of experience specified in the applicable MP	ders", "designed R(s).
feature coding equipment, an	, control se d terrestria	tting procedures, and data col	ta collection m lection. In addit	ethodology. Bra tion to his topo	ADOTD Location and Survey Manual. He has a thorough unders anden has utilized conventional surveying equipment, Real-T graphic survey experience, Branden is also very familiar with e and local levels, as well as for private clients.	ime Kinematic GF
09/22 – 05/23 H.014264 LA 556: Bridges Near Choudrant; LADOTD; Jackson and Lincoln Parishes, LA-Survey Crew Chief. Performed field da collection for Property Survey and Right of Way Maps.						
09/22 – 2	12/22	H.014238 LA 818: Barr Property Survey and R		•	ADOTD; Lincoln Parish, LA-Survey Crew Chief. Performed field	d data collection fo
10/22 – 2	11/22	H.014239 LA 589: Allig Property Survey and R		•	West Carroll Parish, LA-Survey Crew Chief. Performed field	data collection fo
03/21 – 1	2/21 *	MoveBR Nicholson Se collection for Property			Hur); East Baton Rouge Parish, LA–Survey Crew Chief. Pe s.	rformed field dat
06/20 – 0	7/21 *	H.000358.5: US 190: L data collection for Prop		• • •	BI); LADOTD; West Baton Rouge Parish, LA–Survey Crew Chi Maps.	ief. Performed fiel
03/21-0	6/21 *	MoveBR Lee Drive (Hi for Property Survey an		•••	East Baton Rouge Parish, LA-Survey Crew Chief. Performed f	ield data collectio
11/19 – 1	2/20 *	H.001344.5: US 190: LA for Property Survey an			OTD; St. Tammany Parish, LA–Survey Crew Chief. Performed f	field data collectio
04/19 – 1	2/19 *	H.007811.5: Comite R Property Survey and R	-	-	Baton Rouge Parish, LA–Survey Crew Chief. Performed field	data collection fo
06/18 – 0	7/18 *	H.007963.5: Blackwate Property Survey and Ri			t Baton Rouge Parish, LA-Survey Crew Chief. Performed field	l data collection fo
*Previous Emp	lover	· ·				

	Firm em	ployed by: T. Baker Smi t	h, LLC			
APP	Name	Ryan DiSalvo, LSI			Years of relevant experience with this employer	6
	Title	Senior Project Technicia	in	_	Years of relevant experience with other employer(s)	0
Degree(s) / Y	′ears / Spe	cialization		Bachelor of S	cience / 2019 / Geomatics	
Active registr	ration num	nber / state / expiration	date	LSI.0000701 /	[′] Louisiana / 03.31.2024	
Year registered 2019 Discipline			Discipline	Professional L	and Surveyor Technician	
Contract role	e(s) / brief	description of responsil	oilities	Ryan will serv	e as senior project technician for this contract.	
Experience dates (mm/yy-mm/yy) Experience and qualifications relevant to the proposed contract; i.e., "designed drainage", "designed girders", "designed intersection", etc. Experience dates should cover the years of experience specified in the applicable MPR(s).						
•				•	r providing technical support to the survey supervisor by cale generally providing the necessary CAD support to complete th	
07/22–0	ngoing	technical survey suppor	t for topograpl ludes approxir	hic surveys, prop mately 0.34 mile	ension Parish Government; Ascension Parish, LA–Survey Teperty surveys and right of way mapping for the Roddy Road at I es of roadway reconstruction and roundabout intersection im.	A 621 Roundabout
07/22 –	07/23		•		LADOTD; Webster Parish, LA-Sr. Project Technician. Performer roject QAQC for Property Survey and Right of Way Maps.	ed data processing
12/22 –	05/23	-	•	•	West Carroll Parish, LA-Sr. Project Technician. Performed da t QAQC for Property Survey and Right of Way Maps.	ta processing, field
12/22 –	05/23		•	•	TD; Jackson and Lincoln Parishes, LA -Sr. Project Technicia afting and project QAQC for Property Survey and Right of Wa	
05/22 –	02/23		•	•	DTD; Bossier Parish, LA -Sr. Project Technician. Performed dat t QAQC for Property Survey and Right of Way Maps.	ta processing, field
08/22-0	01/23	Microstation/Inroads a	nd DOTD codin	ig for topograph	sh Government; Ascension Parish, LA –Survey Technician. Da nic surveys, title take offs, processing, analyzing and calculatin, of way maps for the roundabout project.	
05/22 –	12/22			• •	LADOTD; Lincoln Parish, LA-Sr. Project Technician. Performe roject QAQC for Property Survey and Right of Way Maps.	d data processing
01/1	19	-		•	0/41); LADOTD; St. Tammany Parish, LA–Senior Project Tech A-3 roadway from LA 435 to Bush, LA.	nician. Compilatior

Firm emp	bloyed by: T. Baker Sm i	ith, LLC					
Name	Laramey Leet			Years of relevant experience with this employer	7		
Title	Party Chief			Years of relevant experience with other employer(s)	10		
Degree(s) / Years / Spec	cialization		N/A				
Active registration num	ber / state / expiration	date	N/A				
Year registered	N/A	Discipline	N/A				
Contract role(s) / brief	description of responsi	bilities	Laramey will s	serve as a survey crew party chief on this contract.			
Experience dates (mm/yy-mm/yy)Experience and qualifications relevant to the proposed contract; i.e., "designed drainage", "designed girders", "designed intersection", etc. Experience dates should cover the years of experience specified in the applicable MPR(s).							
and cross sections. He is very experienced with LADOTD coding procedures and the development of survey surfaces for design. Laramey's project experience includes boundary, topographic and construction staking for roadways, bridges, subdivisions and municipal projects. He is familiar with roadway alignment properties used in developing topographic surveys for LADOTD. Laramey is experienced with static, rapid static, kinematic and real-time kinematic GPS surveying as well as surveys utilizing conventional total stations and robotic total stations.							
08/20-01/23	Contract 44-17598 – Rural Bridge Replacement Initiative Phase I (47 bridge structures); LADOTD; Districts 04, 05, 08, 58–Survey Crew Party Chief. TBS performed control, topographic, and right of way surveys for the replacement of 47 bridge structures. Data						
06/21-5/23	Party Chief. Performed approximately 2000' of	d control, topog of roadway cros	raphic, and rights sections, 500	itiative Phase 2 (40 bridge structures); LADOTD; Districts 04 ht of way surveys for the replacement of 40 bridge structure of stream cross sections, and a detailed bridge survey ar for any takings or servitudes, and these lines portrayed on right	es. Survey included nd sketch. Propert		
10/17–09/18	Performed Data Proce	ssing, project Q n the existing 10	AQC and task r	21); Ascension Parish Government; Ascension Parish, LA–S nanagement for Topographic Surveys and right of way Mapp nd minimal shoulders to 12' travel lanes with four-foot should	oing for 1.5 miles o		
01/18-02/18	-		-	40/41); LADOTD; St. Tammany Parish, LA —Survey Crew Part rrain for the 5.5-mile roadway project.	y Chief. Performed		
7/17-8/17, 12/18		-		LA–Survey Crew Chief. Responsible for establishing project co ject in adding 8' outside shoulders and widening travel lanes			
02/18-10/18		c surveys, SUE (designation sur	scension Parish Government; Ascension Parish, LA–Survey veys, existing drainage map surveys and property surveys the project.			

Identify the team's project experience most relevant to the scope in the advertisement. The projects should be limited to a total of 20, with no more than 5 projects being represented by the prime consultant and with no more than 3 projects represented by each sub-consultant on the team. If more than 5 projects are identified for the prime consultant, all projects identified after the first 5 will not be evaluated. If more than 3 projects are identified for the prime consultant, all projects identified after the first 5 will not be evaluated. If more than 3 projects are identified for a single sub-consultant, all projects identified after the first 3 from that sub-consultant will not be evaluated. Include no more than one page per project. Projects identified shall only include work performed by firms on the team. The projects identified do not necessarily need to have been DOTD projects.

Firm name	T. Baker Smith, LLC	F. Baker Smith, LLC Past Performance						Survey
Project name	ame Rural Bridge Replacement Initiative 87 Structures, Phases I & II Firm responsibility (prime or sub?)							Prime
Project numbe	r Multiple H#s	Owner's	name L	ADO	TD			
Project location Statewide Owner's Project Manager Valerie M. Tourres, PE								
Owner's addre	ss, phone, email	1201 Capito	ol Access Ro	d., Ba	iton Rouge, LA 70802 225.379.	1047 Valerie.Tourres@la.gov		
Services comm	Services commenced by this firm (mm/yy) 08/20				Total consultant contract cost (\$1,000's)			
Services completed by this firm (mm/yy) Ongoing				С	Cost of consultant services provided by this firm (\$1,000's)			

RELEVANCY TO THE ENTITY CONTRACT:

ROW Maps | Topographic Survey

As part of an overall effort by LADOTD to reduce the amount of structurally deficient bridges throughout the state as part of meeting FHWA metrics, LADOTD contracted TBS for the Rural Bridge Replacement Initiative, Phase I and Phase II project which replaced **87 bridge structures**, primarily in North Louisiana, within 14 parishes including Claiborne, Webster, and Red River Parish.

The consultant contract was **complete turnkey project involving inspection**, **surveying**, **ROW**, **geotechnical**, **preliminary and final bridge plans**, **preliminary and final roadway plans**, **construction services**, **scour analysis**, **hydraulic analysis**, **load rating and permanent signing**. TBS was the prime consultant for this contract and is responsible for nearly all contract services including inspection, surveying, ROW, Preliminary and final bridge plans, preliminary and final roadway plans, construction services, scour analysis, hydraulic analysis, load rating and permanent signing for all 87 structures. TBS is coordinating geotechnical investigation and design using sub-consultants. The replacement structures include box culverts, RC Slab spans, and Louisiana Girder (LG) 25 girder span bridges on PPC piles having clear widths ranging from 24' wide to 40' wide.

TBS is also managing and delivering this extensive project through the issuance of fifteen individual and concurrent State Project Numbers/Plan sets. Phase I, which includes 47 bridge structures, is being completed short of a typical 3 to 4 year timeline for this extensive scope of work and LADOTD is scheduled

to let all bridge structures during Federal FY 22-23. Therefore, replacement plans for all 47 bridge sites were due within 21 months, including surveying, geotechnical, design and plan development. The project met this extremely aggressive schedule, and TBS met its initial commitment and delivered Final Plans on 15 out of 15 of the state projects by June 2022. Phase II, which includes 40 bridge structures, is ongoing with all Final Plans to be delivered by September of 2023.



TBS Team: Jean Reulet, III, PLS; Rene Hebert, PLS, PMP; Branden Kinnaird; Laramey Leet, Ryan DiSalvo, LSI

Firm name	T. Baker Smith, LLC	2		Past Performanc	ast Performance Evaluation Discipline(s)*		
Project name	LA 20 Widening				Firm responsibility (prime or	sub?) Prime	
Project numbe	r H.013116	Owner's na	ame LAD	ОТД			
Project locatio	n St. James Paris	h, LA		Owner's Project Manager	Corey J. Landry		
Owner's addre	ss, phone, email	P.O. Box 9424	5, Baton Ro	uge, LA 70804; 225.379.1889; core	y.landry@la.gov		
Services comm	nenced by this firm	n (mm/yy) 0)7/17	Total consultant contract cost (\$	\$7,600		
Services completed by this firm (mm/yy) Ongoing Cost of consul-				Cost of consultant services prov	rided by this firm (\$1,000's)	\$585	

RELEVANCY TO THE ENTITY CONTRACT:

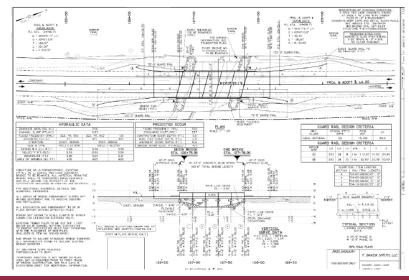
Topographic Survey | ROW Maps

The LA 20 widening project is a safety project featuring asymmetrical roadway widening of the LA 20 two-lane, rural arterial corridor from near LA 307 to South Vacherie by adding 8' outside shoulders and widening travel lanes. Currently, the roadway has no shoulders, narrow travel lanes and an existing borrow canal immediately adjacent to the west side of the roadway section.

The roadway is surrounded by forested swamp land conditions for much of the project's three-mile length. Upon completion, this section of roadway will meet current Rural Arterial standards and provide increased recovery area for errant vehicles. Included within the project is the replacement of a narrow two-lane reinforced concrete slab span bridge near the St. James/Lafourche Parish line. The project is being designed in conjunction with S.P. No. H.009481 – LA 20/ Bayou Chevreuil bridge replacement, which is located near the center of the roadway widening project.

During the initial planning phases, T. Baker Smith, LLC (TBS) conducted the Stage 0 Feasibility study and developed the Line and Grade study using Aerial and Mobile LIDAR. Since the beginning of the design phase, TBS has served as the prime consultant. During the initial design stages, TBS conducted all topographic surveying and Subsurface Utility Engineering (SUE) services for the nearly three-mile project corridor. SUE services consisted of Quality Level B services on all utility facilities within the project and Quality Level A services for larger facilities which crossed the roadway centerline including pipelines, fiber optics and water mains. The project design calls for two 12' travel lanes and two 8' shoulders. TBS is responsible for all geometric design, traffic management plans, plan production of preliminary and final plans, utility conflict analysis and coordination, existing and design drainage mapping, property surveys and right of way mapping.

TBS is also responsible for all bridge design elements including the replacement of a 5-span reinforced concrete slab span bridge using split-phase construction and special design elements. TBS also provided environmental services including wetland delineations, USCG coordination, permit drawing preparation, preparation of the Categorical Exclusion (NEPA) document, Public Meetings and related work. TBS was responsible for coordination of geotechnical investigation and design services including settlement analysis and specialty pavement section features due to the existing site conditions. TBS has completed the 98% preliminary plans and is currently awaiting the acquisition right of way and utility relocation prior to finalizing plans.



TBS Team: Jean Reulet, III, PLS; Rene Hebert, PLS, PMP; David Martinez, PLS; Laramey Leet

Firm name	T. Baker Smith, LLC	Г. Baker Smith, LLC				Past Performance Evaluation Discipline(s)*		
Project name Roddy Road Safety Widening (LA 935 to LA 621)						Firm responsibility (prime or se	ub?) Prime	
Project numbe	er MA-17-01	Owner's name	Asce	nsion Parish Gov	vernment			
Project locatio	Project location Ascension Parish, LA Owner's Pro			Owner's Proj	iect Manager	Mike Enlow		
Owner's addre	ess, phone, email	42077 Church Po	nt Road,	Gonzales, LA 70	737; 225.450.1326	6; menlow@apgov.us		
Services comm	Services commenced by this firm (mm/yy) 9/17 To			Total consultant contract cost (\$1,000's)		\$620		
Services completed by this firm (mm/yy) 12/22 Cost of co				Cost of consult	est of consultant services provided by this firm (\$1,000's)		\$585	

RELEVANCY TO THE ENTITY CONTRACT:

ROW Maps | Topographic Survey

As part of Ascension Parish's Move Ascension Transportation Program, T. Baker Smith, LLC was selected as the prime consultant for the Roddy Road Safety Widening project from LA 935 to LA 621. The project includes 1.5 miles of roadway widening from the existing 10' travel lanes and minimal shoulders to 12' travel lanes with four-foot shoulders and associated roadside ditch improvements. The project also includes the installation of left turn lanes on three approaches at LA 934 and left turn lanes along all approaches at LA 621 including a dedicated right turn lane on the southbound approach. The existing Roddy Road Bridge over Black Bayou will be replaced with a six-span concrete bridge having a 32' clear width to match the new roadway section. All portions of Roddy Road will be reconstructed due to poor pavement and base.

TBS was the prime consultant on this project and was responsible for all roadway design aspects including widening & reconstruction, drainage design, H&V geometric layout, pavement design and turn lane design/geometry. TBS is also responsible for all bridge design including superstructure, substructure and special bridge element design for the accommodation of utilities. TBS' scope of work also included setting survey horizontal and vertical control network, performing all topographic surveys, Subsurface Utility Engineering (Quality Levels D-A), property surveys, Right of Way Mapping, utility relocation coordination, traffic management plans and bidding assistance. TBS also supported environmental permitting activities performed by the Parish.

The Subsurface Utility Engineering (SUE) services were performed in strict accordance with CI/ASCE 38-02 guidelines for all utilities within 75' of either side of the roadway. Quality Level D-B services were provided for all utilities within the 150' wide area of interest and Level A services were provided for

any utility with a diameter greater than 4" which crossed the roadway. Overall, TBS designated over 71,000 linear feet (13+ miles) of subsurface utilities and performed Level A minimally invasive excavations via TBS' vacuum truck at thirty (30) locations including gas transmission pipelines and water mains.

TBS performed property surveys along the 1.5-mile widening project which included 68 parcels. TBS prepared 100% Base and Final Right of Way mapping in accordance with LADOTD Location and Survey requirements.



TBS Team: Jean Reulet, III, PLS; Rene Hebert, PLS, PMP; Laramey Leet

Firm name	T. Baker Smith, LLC	T. Baker Smith, LLC				Past Performance Evaluation Discipline(s)*		
Project name	e LA 3127 Extension: LA 70 to LA 1					Firm responsibility (prime or s	sub?)	Prime
Project numbe	r N/A	Owner's nam	e Asce	nsion Parish Gov	vernment			
Project locatio	n Ascension Paris	sh, LA		Owner's Proj	ject Manager	Michael Enlow		
Owner's addre	ss, phone, email	42077 Churchpo	oint Rd., G	onzales, LA 7073	37 US 225.450.132	6; menlow@apgov.us		
Services comm	Services commenced by this firm (mm/yy) 11/17 Total			Total consultar	otal consultant contract cost (\$1,000's)		\$1,100	
Services completed by this firm (mm/yy) 12/18 Cost of consu				Cost of consult	ant services prov	vided by this firm (\$1,000's)	\$945	

RELEVANCY TO THE ENTITY CONTRACT:

ROW Maps | Topographic Survey

The LA 3127 Extension project is located south of the city of Donaldsonville within Ascension Parish. The project proposes to extend LA 3127 from LA 70 to LA 1 through virgin terrain as a four-lane, divided highway in accordance with the latest LADOTD Design Guidelines. The intention of the new highway is to serve as an economic development corridor as well as a segment of a future West Bank Expressway, which would generally serve to connect I-310 in Boutte, LA to I-10 in Port Allen, LA. TBS served as the prime consultant for this project and is responsible for route selection, environmental, roadway and bridge design and right of way mapping. TBS performed topographic surveys of the nearly five-mile virgin terrain alignment including Subsurface Utility engineering (SUE) Level B and Level A in accordance with CI/ASCE 38-02 for all utilities affected by the project alignment. Level A test holes were conducted on 21 underground pipelines which either crossed the route or were within the right of way of the roadway.

The Subsurface Utility Engineering (SUE) services were performed in strict accordance with CI/ASCE 38-02 guidelines for all utilities within 200' of either side of the roadway alignment. The SUE services extended for a distance of 1,500' beyond the roadway termini in each direction. Quality Level D-B services were provided for all utilities within the 400' wide area of interest and Quality Level A services were provided for any utility with a diameter greater than 4" which crossed the roadway centerline. Subsurface utilities designated as part of the SUE services included water mains, sewer force mains, sewer effluent lines, pipelines carrying various products and ranging from 6" to 30" in diameter, buried electrical services, buried telephone, buried fiber optic telephone, fiber optic television, television, and gas mains. In areas where records research showed no evidence of utilities, TBS swept this virgin terrain using various instruments including pipe

locators and Ground Penetrating Radar (GPR) to detect any unrecorded utilities. Overall, TBS designated nearly 80,000 linear feet of subsurface utilities and performed Level A minimally invasive excavations utilizing TBS vacuum truck at 48 locations including water mains, gas mains, sewer force mains and pipelines. TBS performed the surveying of all Level B and Level A SUE work and prepared deliverables in accordance with CI/ASCE 38-02 guidelines.

TBS performed property surveys along the virgin terrain route which included seven large tracts consisting of more than 1,000 acres and several smaller tracts including batture tracts along Bayou Lafourche. The preliminary base right of way maps were submitted in December 2018. All property surveys and right of way mapping was produced in accordance with LADOTD Location and Survey Guidelines. TBS is beginning the Environmental Assessment (EA) in January 2020.



TBS Team: Jean Reulet, III, PLS; Rene Hebert, PLS, PMP; Laramey Leet

Firm name	T. Baker Smith, LLC					Past Performance Evaluation Discipline(s)*			Survey
Project name	I-12 to Bush: LA 3241 (LA 435 to LA 40/41)					Firm responsibility (prime or	sub?)	Prime	
Project numbe	r H.004113	Owner's	name I	Louisia	ana DOTD				
Project locatio	Project location St. Tammany Parish, LA Owner's Pro			Owner's Proj	iect Manager	Joachim C. Umeozulu, PE			
Owner's addre	ss, phone, email	1201 Capito	ol Access R	d., Ba	ton Rouge, LA	70802, 225.379.13	86, joachim.umeozulu@la.gov		
Services comm	Services commenced by this firm (mm/yy) 02/18			Т	Total consultant contract cost (\$1,000's)		\$2,679)	
Services completed by this firm (mm/yy) 09/19 Cos			Cost of consultant services provided by this firm (\$1,000's)		\$1,818	3			

RELEVANCY TO THE ENTITY CONTRACT:

ROW Maps | Topographic Survey

The I-12 to Bush project was part of the TIMED program established by Act 16 in the 1989 General Session of the LA State Legislature, which is funded by the four cent per gallon fuel tax. The project was an alternative North-South connection that would reduce congestion and delays for those traveling from northern St. Tammany and Washington Parishes to I-12. Its total length is 19.5 miles. The project was broken into three segments for design TBS was the prime consultant for Segment # 3 – LA 435 to LA 40/41. Segment 3 of the corridor begins 500 feet north of LA 435 and ends at the intersection of the new corridor and LA 40/41 in Bush, LA with a total length of approximately 5.5 miles. Segment 3 traverses entirely on new alignment through virgin territory consisting of four lanes with inside and outside shoulders and a depressed median. This high-speed corridor is being designed to RA-2 and RA-3 criteria with control of access throughout much of the project. The project includes several large drainage structures as well as a Type III girder style bridge approximately 500' long over Talisheek Creek.

The scope of services includes providing all necessary roadway and bridge design, topographic surveys, geotechnical engineering, sub-surface utility engineering (SUE), Traffic Management Plans, and related services. TBS established intermediate control points along the project and performed approximately 75% of the topographic surveying with a width of 300' along the mainline. TBS allocated multiple crews in order to complete the topographic survey ahead of schedule, including all utilities with depths provided by the SUE consultant and drainage information required for the preliminary design.

Additional project elements included the hydraulic design and analysis of the entire segment, including 4 major reinforced concrete box culvert crossings, R-Cut and median U-turn openings at both intersections, super-elevation design, graphical grading of U-turns, and special environmental requirements.

TBS also provided Final Right of Way Maps for the project. TBS also served in a Construction Support Role, reviewing Contractor RFI's and Submittals.



TBS Team: Rene Hebert, PLS, PMP; David Martinez, PLS; Ryan DiSalvo, LSI; Laramey Leet

18. Approach and Methodology:

Provide a description of how the work will be performed and provide the proposed project schedule. Include any additional information or description of unique resources that are planned to be used to produce the deliverables. Include any proprietary technologies, methods or approaches that will be used on this project to improve quality or efficiency. If the proposal is for an IDIQ contract, the consultant should review the scope of services in Attachment A to the advertisement to obtain a general understanding of what a typical task order would entail. Based upon that understanding, the consultant should provide a sample schedule that identifies the major milestones, deliverables, tasks, etc., to demonstrate sufficient understanding of a typical task order. The duration of the task order is not required. This section shall be limited to four pages. If more than four pages are included, all pages after the fourth page will not be evaluated.

OUR APPROACH AND METHODOLOGY

Approach and Methodology

T. Baker Smith (TBS) provides full and necessary resources to execute all task orders received under this IDIQ contract. The associates listed on this submittal's organizational chart are our core group whose first responsibility will be to this IDIQ contract and performing/completing the professional boundary surveying and related services for the projects included in the assigned task orders. TBS will pull resources from other offices and groups to ensure the needs of this contract are met, as needed.

TBS will prepare a QA/QC plan specific for this contract based on our firm's current QA/QC policies and procedures. We currently have a set of checklists that we utilize for LADOTD/transportation work including the previously completed Rural Bridge Replacement Initiative (Contract Nos. 4400017598 and 4400019336) and the current Infrastructure Investment and Jobs Act (IIJA) Off System Bridge Program (Contract No. 44000258027). The checklists are used by our surveyors when reviewing data. TBS also keeps an archive of feedback and comments from completed projects provided by LADOTD for future reference. The contract QA/QC plan will be delivered within ten (10) business days of receipt of award notification if selected.

Once a proposed task order is received from LADOTD's Location and Survey Department, the TBS Project Manager will be available to meet with the LADOTD's Task Manager to discuss project objectives and the overall scope, schedule, and effort needed to complete the task order. During this discussion, atypical project needs, and task order specific methods and equipment may be discussed.



When the scope and effort to complete the task order are accepted, the TBS Project Manager will begin the steps to create a Project Management Plan (PMP). Personnel will be assigned to the task order at this time including a project surveyor to oversee the execution of the survey work. A work breakdown structure will be created to determine a schedule of milestones to achieve, schedule of personnel, task specific QA/QC plan, communication plan, and a deliverable breakdown.



If it is determined to benefit the task order due to size or complexity, a written PMP report will be submitted as a deliverable to the LADOTD Task Manager.

Tasks and Milestones

The individual tasks associated with preparing a set of right of way maps are scheduled in a sequence that coincides with major project design milestones. For this reason, there are often gaps or periods of contract time suspension in the right of way map preparation process as the design is being completed. All work performed should generally adhere to Louisiana Administrative Code, Title 46, Part LXI, Chapter 29 – Standards of Practice for Boundary Surveys. While a scope of this nature would typically fall under the Route Survey Classification, it is understood that LADOTD right of way maps do deviate from the standards as outlined above. Surveyors should also refer to the LADOTD Location and Survey Manual for precise instructions on the preparation of right of way maps.

1. **Property Survey** – The property survey is performed upon completion of 60% Preliminary Plans. Following receipt of Notice To Proceed (NTP), the TBS Project Surveyor will perform sufficient research to obtain title takeoffs including current deeds, survey plats, and other relevant information for each landowner potentially affected by right of way acquisition as well as any adjoining properties that may assist in determining the existing highway right of way and property boundaries. LADOTD's General Files Section will often have archived existing right of way plans which can be used by the surveyor. Occasionally, right of way deeds may be available via parish conveyance records. At this time, TBS will request the survey control information as established under the previously completed Topographic Survey.

A detailed field pack will be prepared including appropriate maps and landowner deeds, project control data, safety requirements, field objectives, special instructions, and timeline for data acquisition. All field personnel will have the required ATSSA Certification requirements. Calibration checks will be performed on all field equipment before the field work begins and at necessary intervals as determined in the task specific QA/QC plan in the PMP. **2.** The project surveyor will review all field pack information with the survey crew at the start of the survey. *As this contract covers LADOTD Districts 02, 61 and 62, the TBS Project Manager has the ability to utilize resources from our Thibodaux, Metairie, Prairieville and Covington offices to minimize field crew travel time while also tapping into an experienced team with local knowledge of this region.*

Following arrival on site, TBS survey crews will recover project control and attempt to speak with landowners within the project limits. Landowner communication not only allows the survey crews to obtain permission to enter private property, but to also acquire verbal testimony related to the location of boundaries where physical evidence is not present. In areas where deeds are ambiguous and traditional boundary monumentation is not recovered, survey crews should search for evidence of possession such as fence lines and tree lines. It is imperative that sufficient evidence is recovered to establish the locations of all boundary lines to be crossed by the proposed right of way. Multiple trips to site may be necessary as data is analyzed and additional research is performed.

Once the field survey begins, the project surveyor will maintain daily communication with the survey crew and be the main point of contact for the survey crew if an issue should arise. Clear and concise field notes will be taken at the time of the survey in LADOTD issued field books and in accordance with the instructions in the Survey Manual. All information obtained by the project surveyor from the field crew will be reported to the contract's project manager to report to LADOTD's task manager as needed. The field crew will submit field data daily for processing and review by the project surveyor.

All data received from the field will be processed using DOTD CAD standards through MicroStation & InRoads. Once data is processed and reviewed, it

will be added to the project base map and upon the completion of data collection the base map will be QA/QC'd to verify all project objectives have been met.

Prior to submittal, the surveyor shall confirm that property survey is prepared in accordance with the checklist located in Addendum A of the Location and Survey Manual. Upon completion of the property survey, the surveyor shall provide an electronic text file listing coordinates and descriptions of all found monuments and a .PDF copy of all documents (plats, maps, deeds, etc.) used to determine property line locations. The surveyor shall also provide a sketch in Microstation and .PDF formats showing all surveyed property lines and existing right of way with ties to project centerline.

. **60% Base Right of Way Maps** – Following acceptance of the property survey and as the design engineer is preparing the 90% Preliminary Plans, the surveyor shall commence preparation of the 60% Base Right of Way Maps.

If not previously provided, the Surveyor shall request Title Research Reports from LADOTD's Real Estate Section at this time. Title updates will subsequently be provided to the surveyor periodically throughout the right of way map preparation process. The surveyor will also request required right of way lines, .ALG file and project centerline from the design engineer.

Utilizing the existing property, servitude and right of way lines as determined by the property survey, the surveyor shall commence with the 60% Base Maps. A complete set of maps consists of a title sheet, plan sheet(s) prepared at a legible scale, and residual map sheet(s) displaying the remaining area of all tracts affected by right of way acquisition. According to Addendum A of the Location and Survey Manual, below is a brief list of items required to be shown on the maps. The surveyor shall refer to the 60% Base Right of Way Map Checklist also included in said manual to ensure that all necessary information is included.

- Project Centerline with station numbers shown every 500 feet and at all P.C.s and P.T.s of curves
- Centerline Bearing and Curve Data
- Major Improvements Within 50 Feet of Required Right of Way Lines Including Dimensions and Descriptions
- Street Names and Width, Subdivision Names and Lot/Block/Square Numbers
- Parcel Numbers of Each Separate Ownership
- Area of Each Required Parcel to the Nearest .001 Acres and 0.1 Square feet
- Acquisition data in Tabular Form

- Revision Block Including Dates and Description of Revisions and Name of person Making the Revisions
- Property Lines and Lot lines Crossed by Proposed Right of Way Lines
- Existing Servitude Lines
- Correct Ownership of Affected Properties as Listed in Conveyance Records
- Section, Township, Range and Parish Lines
- Physical Boundary Markers Recovered During the Field Investigation with a Description of Each

TBS has compiled a library of comments and mark-ups provided by LADOTD on previously completed right of way maps. These are reviewed and referenced on all new projects for QAQC and formatting purposes.

3. Final Right of Way Map Check Prints – Following completion the 60% Base Maps, a Joint Plan Review (JPR) meeting will be held. This meeting generally includes the surveyor responsible for the right of way maps, the project design engineer, and members of the LADOTD Road Design, Location and Survey, Real Estate and Right of Way Departments. Other individuals may be included in the meeting as deemed necessary. The meeting allows all entities to provide feedback regarding the geometry of the proposed required right of way and map formatting.

Based on the feedback provided in the JPR meeting, the surveyor will prepare the Final Right of Way Map Check Prints. At this time, bearings and distances will be added to the plan sheets on each required parcel. While not required as a deliverable item at this stage, the surveyor will prepare meets and bounds descriptions for each required parcel using the Cogowin program. The bearings, distances, and areas as calculated by Cogowin will be compared to what is shown on the plan sheets as a QAQC measure. It is preferred to catch any discrepancies at this point rather than waiting until final map preparation.

The Final Right of Way Check Print submittal includes a .PDF copy of the maps only.

4. Final Right of Way Maps – Any comments provided by LADOTD regarding the Final Check Prints are addressed by the surveyor at this time. In preparation of the final maps, the surveyor will review the Final Right of Way Map Checklist located in Addendum A of the Location and Survey Manual to ensure map conformance. This submittal typically coincides with the 60% Final Plans. Included in the deliverables are the following:

- A. Parcel Description IN File
- B. Title Reports edited to include the parcel designations on the cover sheet and named by State Project No., Required Parcel No. and date of report
- C. .PDF and 22" x 34" Film copies of Final Right of Way Map Sheets
- D. Surveyor's Certification Letter

Following completion of QA/QC at each phase, the deliverable files will be uploaded to project wise or copied to USB thumb drive and the necessary hard copies will be hand delivered to the LADOTD.

Any comments received will be addressed in a timely manner. Once we are notified of the deliverable's acceptance, the contract's project manager will request feedback from the LADOTD task manager regarding performance improvements for future task orders.

TBS understands the transition in cad standards coming to LADOTD. The TBS staff is on the leading edge of the transition to Bentley Open Roads Designer (Open Roads).

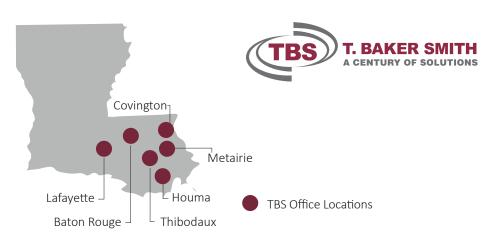
Schedule

In preparing a schedule for typical task order, the project will be divided into the four tasks as described above. The timeline is largely driven by project design and as such, the Right of Way Mapping Task Order may see extended periods of inactivity between submittal of each phase. It has been our experience that the property survey task is typically the most time consuming, while the subsequent tasks extend only a couple weeks depending on the size of the project.

		Ν	ΛΟΓ	NTH	S	
Stage/Task Orders	1	2	3	4	5	6
Property Survey		1			1	-
LADOTD Review	i	1				i
60% Base Right-of-Way Maps	1	1		1		I
LADOTD Review	1		- 1		1	
JPR/Final Right-of-Way Map Check Prints						
LADOTD Review	1	I I	1	1		I
Final Right-of-Way Maps	I I		I I	I	:	I I

Additional Considerations

The TBS team dedicated to this contract will be housed in offices throughout southern Louisiana with offices in Baton Rouge, Thibodaux, Houma, Metairie, Covington, and Lafayette. TBS also has an extensive fleet of amphibious and marine vessels allowing the firm to survey in the harshest Louisiana terrains.



TBS has been providing professional surveying and design consulting solutions to clients in south Louisiana for 110 years. We believe that our experience, resources, office locations, enthusiasm, and commitment to excellence make us uniquely qualified to provide the high level of service that should be expected on this type of project. We understand that a great deal of work goes into projects that improve the quality of life in our communities. That is why we tailor our solutions with stakeholders to work safely by collaborating across locations and practice areas throughout the project life cycle.

While evaluating T. Baker Smiths qualifications, please consider the following unique qualities of our firm that will be an asset to your project:

- A firm committed to work zone safety with field crews who have completed the required ATSSA Work Zone training for TCS/TCT and Flaggers.
- A project team comprised of not only survey staff, but engineering staff at multiple project levels with extensive roadway and bridge design experience to ensure seamless coordination among disciplines.
- A team of integrated, multi-disciplined professionals who have worked together on similar projects for LADOTD for the last 20+ years.

- Office locations which provide direct and immediate access not only to projects throughout the state, but to your staff at LADOTD.
- A firm with vast equipment resources capability of allocating multiple survey crews to the project, aiding in project delivery time and completeness.
- A firm committed to LADOTD procedures and experienced in providing surveys to LADOTD using MicroStation, InRoads, and CADconform.

TBS appreciates the opportunity to submit our proposal for the IDIQ Contract for Professional Boundary Surveying Services in Districts 02, 61 and 62 to the Louisiana Department of Transportation and Development, and we look forward to a continued working relationship with LADOTD.

For all contracts where a firm on the team is a prime consultant or sub-consultant and where a) the consultant selection was made by DOTD, and b) a contract was executed by the consultant and the contracting entity by the date the advertisement for this proposal was posted, list all work meeting the following criteria:

1) one of the team's firms is responsible for the performance of the work;

2) authorization to perform the work has been provided, as provided in the contract between the consultant and the contracting entity;

3) the work has not yet been performed and invoiced; and

4) the work is not currently suspended for an indefinite period of time.

For indefinite delivery/indefinite quantity (IDIQ) contracts, list open Task Orders individually.

List only the portion of the fees attributable to firms on the team.

Firm(s) All firms must be represented in this table	Past Performance Evaluation Discipline(s) *	Contract Number and State Project Number	Project name	Remaining Unpaid Balance**
T. Baker Smith, LLC	Survey	4400019336/H.014239	LA 589: Lyon Bayou Bridge	\$1,008
T. Baker Smith, LLC	Survey	4400019336/H.014264	LA 556: Bridges Near Choudrant	\$6,310
T. Baker Smith, LLC	Survey	4400021973/H.014414	LA 22: Bedico Creek – Pine Creek Dr.	\$52,712
T. Baker Smith, LLC	Survey	4400021973/H.015587	LA 3211 @ Yokley Road Roundabout	\$41,648
T. Baker Smith, LLC	Survey	4400025027/H.015339	Lakeside Loop Over Yocum Creek	\$115,000
T. Baker Smith, LLC	Survey	4400025027/H.015442	Bobby Gaspard Crossing Over Bayou Glaise	\$55,600
T. Baker Smith, LLC	Survey	4400025027/H.015443	Bordelon Crossing Over Bayou Rouge	\$38,000
T. Baker Smith, LLC	Survey	4400025027/H.015444	Shady Grove Road Over Middle Creek	\$150,000
T. Baker Smith, LLC	Survey	4400025027/H.015445	Harrisonburg Road Over Nantaches Creek	\$55,000
T. Baker Smith, LLC	Survey	4400025027/H.015446	Craigerville Road Over Mayhaw Branch	\$55,000
T. Baker Smith, LLC	Survey	4400025027/H.015447	Cutts Road Over Hemphill Creek	\$55,000
T. Baker Smith, LLC	Survey	4400025027/H.015448	Philadelphia Road Over Haines Creek	\$55,000
T. Baker Smith, LLC	Survey	4400025027/H.015449	Grand Staff Road Over Creek	\$55,000
T. Baker Smith, LLC	Other (Subsurface Utility Engineering)	4400014661/H.004100.5	I-10: LA 415 to Essen on I-10 & I-12	\$8,726
T. Baker Smith, LLC	Other (Subsurface Utility Engineering)	4400014661/H.003931.5	Calcasieu River Bridge (HBI)	\$70,423
T. Baker Smith, LLC	Bridge	4400013407/H.013199	Country Estates Dr. Over St. Louis Bayou	\$799
T. Baker Smith, LLC	Bridge	4400019336/H.014217	LA 537: Bridges Near Plain Dealing	\$14,625
T. Baker Smith, LLC	Bridge	4400019336/H.014218	LA 2A: Thorny Branch & Indian Creek Brs	\$1,337
T. Baker Smith, LLC	Bridge	4400019336/H.014219	LA 507: Creek Bridges Near Simsboro	\$5,778

Firm(s) All firms must be represented in this table	Past Performance Evaluation Discipline(s) *	Contract Number and State Project Number	Project name	Remaining Un- paid Balance**
T. Baker Smith, LLC	Bridge	4400019336/H.014222	LA 516: Poland Branch Bridge	\$667
T. Baker Smith, LLC	Bridge	4400019336/H.014228	LA 159: Bridges Near Shongaloo	\$11,360
T. Baker Smith, LLC	Bridge	4400019336/H.014231	LA 153: Topy Creek Relief & Drain Brs	\$56,184
T. Baker Smith, LLC	Bridge	4400019336/H.014236	LA 3008: Bridges Near Cotton Valley	\$72,278
T. Baker Smith, LLC	Bridge	4400019336/H.014238	LA 818: Barnet Springs & Creek Bridges	\$4,121
T. Baker Smith, LLC	Bridge	4400019336/H.014239	LA 589: Lyon Bayou Bridge	\$13,224
T. Baker Smith, LLC	Bridge	4400019336/H.014264	LA 556: Bridges Near Choudrant	\$34,280
T. Baker Smith, LLC	Bridge	4400025027/H.015339	Lakeside Loop Over Yocum Creek	\$35,210
T. Baker Smith, LLC	Bridge	4400025027/H.015442	Bobby Gaspard Crossing Over Bayou Glaise	\$19,684
T. Baker Smith, LLC	Bridge	4400025027/H.015444	Shady Grove Road Over Middle Creek	\$58,104
T. Baker Smith, LLC	Bridge	4400025027/H.015445	Harrisonburg Road Over Nantaches Creek	\$13,146
T. Baker Smith, LLC	Bridge	4400025027/H.015446	Craigerville Road Over Mayhaw Branch	\$13,146
T. Baker Smith, LLC	Bridge	4400025027/H.015447	Cutts Road Over Hemphill Creek	\$13,146
T. Baker Smith, LLC	Bridge	4400025027/H.015448	Philadelphia Road Over Haines Creek	\$13,491
T. Baker Smith, LLC	Bridge	4400025027/H.015449	Grand Staff Road Over Creek	\$12,556
T. Baker Smith, LLC	Environmental	4400019336/H.014217	LA 537: Bridges Near Plain Dealing	\$4,470
T. Baker Smith, LLC	Environmental	4400019336/H.014218	LA 2A: Thorny Branch & Indian Creek Brs	\$0
T. Baker Smith, LLC	Environmental	4400019336/H.014219	LA 507: Creek Bridges Near Simsboro	\$2,411
T. Baker Smith, LLC	Environmental	4400019336/H.014222	LA 516: Poland Branch Bridge	\$1,052
T. Baker Smith, LLC	Environmental	4400019336/H.014228	LA 159: Bridges Near Shongaloo	\$6,022
T. Baker Smith, LLC	Environmental	4400019336/H.014231	LA 153: Topy Creek Relief & Drain Brs	\$15,059
T. Baker Smith, LLC	Environmental	4400019336/H.014236	LA 3008: Bridges Near Cotton Valley	\$20,854
T. Baker Smith, LLC	Environmental	4400019336/H.014238	LA 818: Barnet Springs & Creek Bridges	\$1,721
T. Baker Smith, LLC	Environmental	4400019336/H.014239	LA 589: Lyon Bayou Bridge	\$6,535
T. Baker Smith, LLC	Environmental	4400019336/H.014264	LA 556: Bridges Near Choudrant	\$16,941
T. Baker Smith, LLC	Environmental	4400025027/H.015339	Lakeside Loop Over Yocum Creek	\$38,000
T. Baker Smith, LLC	Environmental	4400025027/H.015442	Bobby Gaspard Crossing Over Bayou Glaise	\$24,000

Firm(s) All firms must be represented in this table	Past Performance Evaluation Discipline(s) *	Contract Number and State Project Number	Project name	Remaining Unpaid Balance**
T. Baker Smith, LLC	Environmental	4400025027/H.015443	Bordelon Crossing Over Bayou Rouge	\$40,000
T. Baker Smith, LLC	Environmental	4400025027/H.015444	Shady Grove Road Over Middle Creek	\$70,000
T. Baker Smith, LLC	Environmental	4400025027/H.015445	Harrisonburg Road Over Nantaches Creek	\$40,000
T. Baker Smith, LLC	Environmental	4400025027/H.015446	Craigerville Road Over Mayhaw Branch	\$40,000
T. Baker Smith, LLC	Environmental	4400025027/H.015447	Cutts Road Over Hemphill Creek	\$40,000
T. Baker Smith, LLC	Environmental	4400025027/H.015448	Philadelphia Road Over Haines Creek	\$22,500
T. Baker Smith, LLC	Environmental	4400025027/H.015449	Grand Staff Road Over Creek	\$40,000
T. Baker Smith, LLC	Other (Hydraulics)	4400025027/H.015445	Harrisonburg Road Over Nantaches Creek	\$17,000
T. Baker Smith, LLC	Other (Hydraulics)	4400025027/H.015446	Craigerville Road Over Mayhaw Branch	\$17,000
T. Baker Smith, LLC	Other (Hydraulics)	4400025027/H.015447	Cutts Road Over Hemphill Creek	\$17,000
T. Baker Smith, LLC	Other (Construction Support)	4400013203/H.001344	US 190: LA 437 to US 190 Bus (Ph 1)	\$92,580
T. Baker Smith, LLC	Other (Construction Support)	4400004726/H.004113	LA 3241: LA 435 to LA 40/41	\$102,092
T. Baker Smith, LLC	Other (Construction Support)	4400008113/H.011152	I-12: US 190 to LA 59	\$85,282
T. Baker Smith, LLC	Other (Construction Support)	4400017598/H.013942	LA 9: Middle Fork Bayou and Creek Bridges	\$26,186
T. Baker Smith, LLC	Other (Construction Support)	4400025027/H.015339	Lakeside Loop Over Yocum Creek	\$18,000
T. Baker Smith, LLC	Other (Construction Support)	4400025027/H.015339	Lakeside Loop Over Yocum Creek	\$18,000
T. Baker Smith, LLC	Other (Construction Support)	4400025027/H.015442	Bobby Gaspard Crossing Over Bayou Glaise	\$8,400
T. Baker Smith, LLC	Other (Construction Support)	4400025027/H.015443	Bordelon Crossing Over Bayou Rouge	\$7,000
T. Baker Smith, LLC	Other (Construction Support)	4400025027/H.015444	Shady Grove Road Over Middle Creek	\$20,000
T. Baker Smith, LLC	Other (Construction Support)	4400025027/H.015445	Harrisonburg Road Over Nantaches Creek	\$6,000
T. Baker Smith, LLC	Other (Construction Support)	4400025027/H.015446	Craigerville Road Over Mayhaw Branch	\$6,000
T. Baker Smith, LLC	Other (Construction Support)	4400025027/H.015447	Cutts Road Over Hemphill Creek	\$6,000
T. Baker Smith, LLC	Other (Construction Support)	4400025027/H.015448	Philadelphia Road Over Haines Creek	\$6,000
T. Baker Smith, LLC	Other (Construction Support)	4400025027/H.015449	Grand Staff Road Over Creek	\$5,500
T. Baker Smith, LLC	Other (Contract management)	4400019336/H.014217	LA 537: Bridges Near Plain Dealing	\$4,688
T. Baker Smith, LLC	Other (Contract Management)	4400019336/H.014218	LA 2A: Thorny Branch & Indian Creek Brs	\$446
T. Baker Smith, LLC	Other (Contract Management)	4400019336/H.014219	LA 507: Creek Bridges Near Simsboro	\$782

Firm(s) All firms must be represented in this table	Past Performance Evaluation Discipline(s) *	Contract Number and State Project Number	Project name	Remaining Unpaid Balance**
T. Baker Smith, LLC	Other (Contract Management)	4400019336/H.014222	LA 516: Poland Branch Bridge	\$161
T. Baker Smith, LLC	Other (Contract Management)	4400019336/H.014228	LA 159: Bridges Near Shongaloo	\$1,458
T. Baker Smith, LLC	Other (Contract Management)	4400019336/H.014231	LA 153: Topy Creek Relief & Drain Brs	\$10,566
T. Baker Smith, LLC	Other (Contract Management)	4400019336/H.014236	LA 3008: Bridges Near Cotton Valley	\$6,774
T. Baker Smith, LLC	Other (Contract Management)	4400019336/H.014238	LA 818: Barnet Springs & Creek Bridges	\$1,646
T. Baker Smith, LLC	Other (Contract Management)	4400019336/H.014239	LA 589: Lyon Bayou Bridge	\$9,584
T. Baker Smith, LLC	Other (Contract Management)	4400019336/H.014264	LA 556: Bridges Near Choudrant	\$16,725
T. Baker Smith, LLC	Other (Contract Management)	4400025027/H.015339	Lakeside Loop Over Yocum Creek	\$12,000
T. Baker Smith, LLC	Other (Contract Management)	4400025027/H.015442	Bobby Gaspard Crossing Over Bayou Glaise	\$6,000
T. Baker Smith, LLC	Other (Contract Management)	4400025027/H.015443	Bordelon Crossing Over Bayou Rouge	\$10,000
T. Baker Smith, LLC	Other (Contract Management)	4400025027/H.015444	Shady Grove Road Over Middle Creek	\$20,000
T. Baker Smith, LLC	Other (Contract Management)	4400025027/H.015445	Harrisonburg Road Over Nantaches Creek	\$4,000
T. Baker Smith, LLC	Other (Contract Management)	4400025027/H.015446	Craigerville Road Over Mayhaw Branch	\$4,000
T. Baker Smith, LLC	Other (Contract Management)	4400025027/H.015447	Cutts Road Over Hemphill Creek	\$4,000
T. Baker Smith, LLC	Other (Contract Management)	4400025027/H.015448	Philadelphia Road Over Haines Creek	\$4,000
T. Baker Smith, LLC	Other (Contract Management)	4400025027/H.015449	Grand Staff Road Over Creek	\$4,000
T. Baker Smith, LLC	Other (Contract Management)	4400025027/H.015444	Shady Grove Road Over Middle Creek	\$20,000
T. Baker Smith, LLC	Road	4400017007/H.012812	US 190 at Northshore and Camp Villere	\$5,020
T. Baker Smith, LLC	Road	4400013407/H.013199	Country Estates Dr. Over St. Louis Bayou	\$750
T. Baker Smith, LLC	Road	4400019336/H.014217	LA 537: Bridges Near Plain Dealing	\$16,394
T. Baker Smith, LLC	Road	4400019336/H.014218	LA 2A: Thorny Branch & Indian Creek Brs	\$2,610
T. Baker Smith, LLC	Road	4400019336/H.014219	LA 507: Creek Bridges Near Simsboro	\$6,007
T. Baker Smith, LLC	Road	4400019336/H.014228	LA 159: Bridges Near Shongaloo	\$25,026
T. Baker Smith, LLC	Road	4400019336/H.014231	LA 153: Topy Creek Relief & Drain Brs	\$55,568
T. Baker Smith, LLC	Road	4400019336/H.014236	LA 3008: Bridges Near Cotton Valley	\$71,486
T. Baker Smith, LLC	Road	4400019336/H.014239	LA 589: Lyon Bayou Bridge	\$21,124
T. Baker Smith, LLC	Road	4400019336/H.014264	LA 556: Bridges Near Choudrant	\$34,525

Firm(s) All firms must be represented in this table	Past Performance Evaluation Discipline(s) *	Contract Number and State Project Number	Project name	Remaining Unpaid Balance**
T. Baker Smith, LLC	Road	4400025027/H.015339	Lakeside Loop Over Yocum Creek	\$81,790
T. Baker Smith, LLC	Road	4400025027/H.015442	Bobby Gaspard Crossing Over Bayou Glaise	\$36,316
T. Baker Smith, LLC	Road	4400025027/H.015444	Shady Grove Road Over Middle Creek	\$157,896
T. Baker Smith, LLC	Road	4400025027/H.015445	Harrisonburg Road Over Nantaches Creek	\$27,854
T. Baker Smith, LLC	Road	4400025027/H.015446	Craigerville Road Over Mayhaw Branch	\$27,854
T. Baker Smith, LLC	Road	4400025027/H.015447	Cutts Road Over Hemphill Creek	\$27,854
T. Baker Smith, LLC	Road	4400025027/H.015448	Philadelphia Road Over Haines Creek	\$32,509
T. Baker Smith, LLC	Road	4400025027/H.015449	Grand Staff Road Over Creek	\$28,944
T. Baker Smith, LLC	Road	4400019336/H.014222	LA 516: Poland Branch Bridge	\$1,325
T. Baker Smith, LLC	Road	4400019336/H.014238	LA 818: Barnet Springs & Creek Bridges	\$4,241

20. Certifications/Licenses:

If the advertisement requires submission of licenses and/or certificates, include them here. Otherwise, leave this section blank.

21. QA/QC Plan:

If the advertisement requires submission of a QA/QC plan, include it here. Otherwise, leave this section blank. If a QA/QC plan is included in this section and was not required by the advertisement, it will be redacted.

22. Sub-consultant information:

If one or more sub-consultants will be used, provide the name, address, point of contact and phone number for each. Otherwise, leave this section blank.

Firm Name (Name must match as registered with Louisiana's Secretary of State)	Address	Point of Contact and email address	Phone Number

23. Location:

If location is an evaluation criterion for this advertisement and the prime consultant intends to establish a local presence, describe the plan for doing so. Otherwise, leave this section blank. Any information included in this section will be redacted if not required by the advertisement.